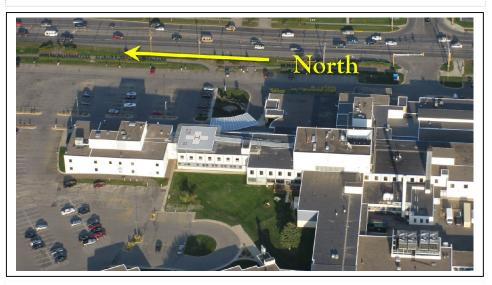
Гwo		S	Site Review Date: 9-8-2009
Winona, MN		Winona Health	
GPS ID: Radio Preset: Heading/Dist: ETE / Fuel:		Airspace: Weather: n Nearest Aprt: s VORTAC:	G KONA -111.4 KONA (G) ONA 125°/4.4
Comm/Flight Follo	wing/Medical St	<u>ipport</u>	
Pad Information		Lighting	
Surface / Elev:		PCL:	No
TLOF/FATO:		Beacon:	Yes
Max Pad Weight:		Perimeter:	Amber
Max Rotor Diam:	45 ft	Flood:	No

Preferred App/Dep:

Obstructions / Cautions / Notes

Rooftop helipad. 400 foot tower ³/₄ mile ESE. 50 foot power lines running N/S along W edge of road E of hospital. Multiple antennas on bluffs West of hospital.




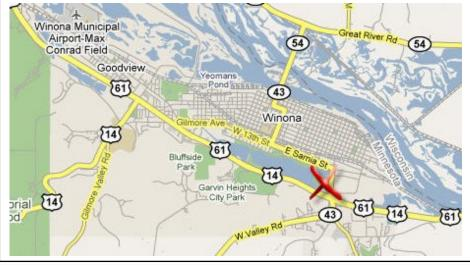
Winona, MNWinona Health(MN39)N 44° 01.94' W 91° 37.37'IMPORTANT: The pilot retains full responsibility for safe and legal flight operations, regardless of data presented on this page.

Two	Site Review Date: 9-8-2009	
Winona, MN	Winona Health	
Jet-A Fuel InformationNearest Fuel:KONAPhone:507-452-2220	<u>Nearest Weather Reporting</u> KONA 111.4 507-453-2991	
Hospital Information Unit: Unit Phone: 507-454-3650 Addr: 855 Mankato Avenue Winona, MN 55987 County: Winona	Frequency/PL (Wulf / Tone / Tech): T-155.385 / PL 15 / 103.5 / 13 R-155.385 / PL 15 / 103.5 / 13 Encode: MRI:	

Additional Notes

Hospital SE side of town, E end of lake. Rooftop helipad NE section of hospital.





Winona, MNWinona Health(MN39)N 44° 01.94' W 91° 37.37'IMPORTANT: The pilot retains full responsibility for safe and legal flight operations, regardless of data presented on this page.